Meeting
Thursday 12th May 2022

Chearsley
Village
Historical
Society



Chearsley over the years.....

In the early years of the 1st Millennium a 'Roman Road' (from Dorchester to Alconbury) ran though our village

Chronicles from the 4th & 5th century, report that 'Cerdic the Saxon' defeated the Britons in a major battle near our village??


Our village (Cerdeslai) is mentioned in the Domesday Book (1086)

Until the arrival of the Black Death in the mid-1300s, the community of our village was located in the fields below St Nicholas Church??


In 1538, our village church formed part of the 'gift' of the parsonage of Notley Abbey to Christ Church Oxford at the time of the Reformation.

In the early 1800s there were still seven farms (and five pubs) within the village.

From the early 20th Century, the population of our village has more than doubled to well over 500 residents.




Dennis Lane
Published 1977



Ted Hooton
Published 1994


Celebrating our heritage – 2018 to date





St Nicholas' Church HISTORY DAY Sunday 20th March 2.00 ~ 4.00 pm · Our church is named after St Nicholas, the patron saint of children. · It was originally a tiny Anglo Saxon chapel dating back to the 11th century. · There used to be a 'Devil's Door' behind the font for evil spirits to fly out during baptisms. · Our Communion chalice is Elizabethan -Discover all of this and much more.... View Chearsley from the top of the church tower. Visit the bell-ringing room, and ring the Sanctus Bell. Discover entries in our church records, with Church History Baptisms dating back to 1800. Enjoy afternoon tea in our beautiful churchyard with family crafts and a treasure hunt. It's free and there's no need to book. For more information contact Sharon Sampson sharon@cloverdale.biz Alicia Howard alicia@greatbarn.net Sara Turnbull sjt3456@gmail.com All Welcome

June 2019





March 2022



The Stockwell Restoration Project

"...in 1538 'Cherdeley Well' was mentioned in a gift of the parsonage to Christ Church, Oxford...."

'Holy Wells of Buckinghamshire' (2003)
James Rattue

Autumn 2021

Extensive restoration and landscaping works commenced, including the pond and adjacent drainage system

Current:

Remaining works include:

- Further landscaping
- Kerbing works
- Restoration of 'original' pump
- Completion of historical research



c.1900



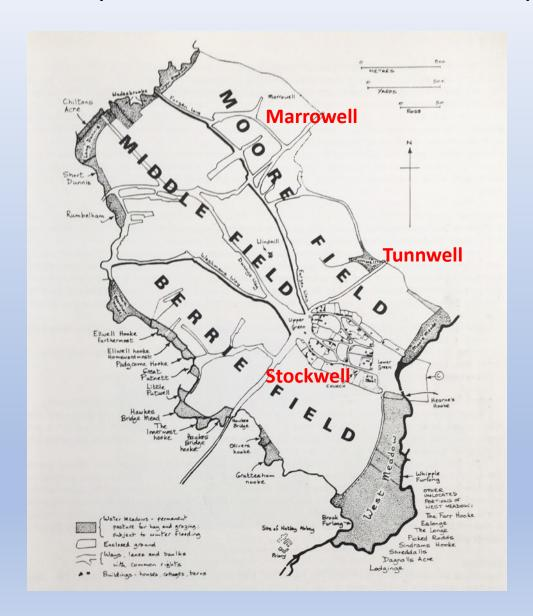
January 2021



January 2022



Holy Wells – within Chearsley Parish boundary




Sources:

Map of Chearsley Parish (1624) drawn by Ted Hooton, based on a number of historical sources.

Published in 'Chearsley – Living Through History (1994)

'Holy Wells of Buckinghamshire' (2003) James Rattue



Chearsley Village Heritage Trail.....some ideas

- Traditional sign on Village Green
- Interpretation boards at key sites
 e.g. St Nicholas Church, The Stockwell, Village Green
- Traditional 'fingerpoint' signs to replace current 'public footpath' signage
- Plaques (inc. QR Code linking to an audio commentary) located at key sites of 'historical interest' within village 'conservation area':
 - former village school and village pond
 - former village shops
 - houses where traditional crafts were undertaken
 - former village pubs
 - current 'listed buildings'*
 - other sites?








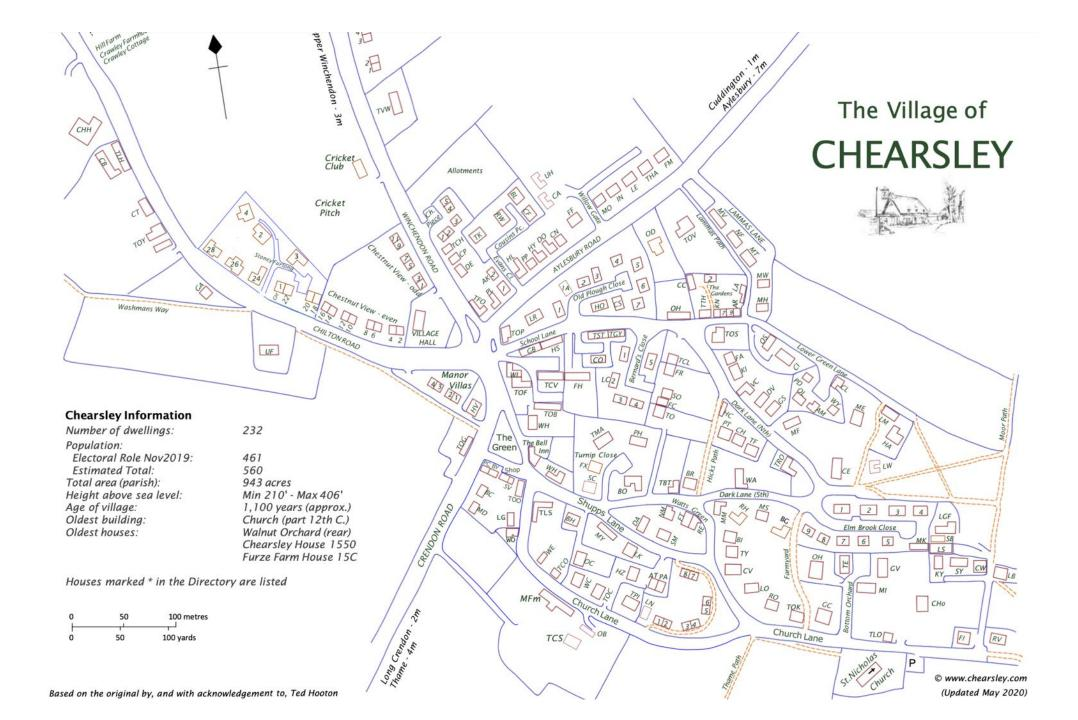


^{* &}lt;a href="https://britishlistedbuildings.co.uk/search/?q=Chearsley">https://britishlistedbuildings.co.uk/search/?q=Chearsley

Example of village sign – Marsworth Village

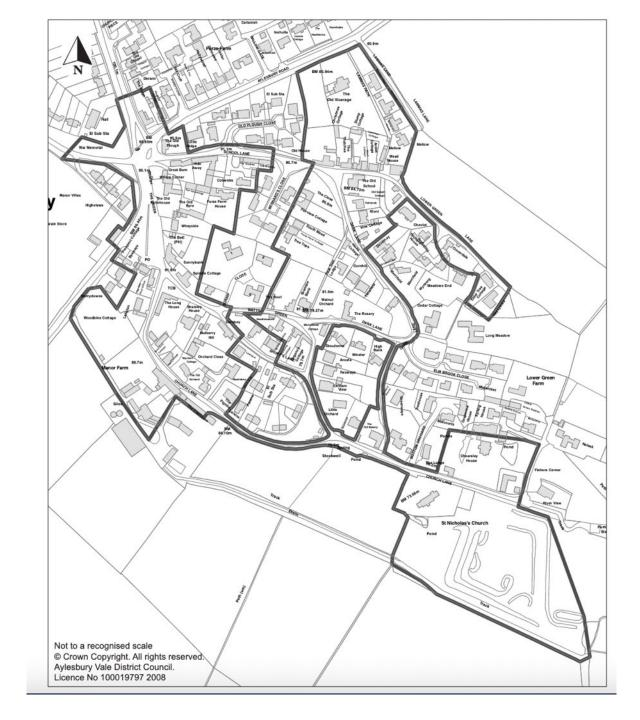






Chearsley Village: Conservation Area (1991)

https://www.aylesburyvaledc.gov.uk/sites/default/files/page_downloads/Chearsley-CA.pd



'A walk about old Chearsley....' (Dennis Lane 1977)

Walk No.1

The Bell – down Church Lane, passing....

'The Old Post Office', 'Sunrise' ('The Long House'), 2 cottages - 'West End Cottage' & 'The Cottage' - 'Manor Farmhouse', 'The White House' ('The Old Bakery') 'The Stockwell', 'St Nicholas Church' 'Chearsley House'.

Walk No. 2


The Bell – down Shupps Lane to Watts Green and top of Dark Lane, passing...

3 cottages – 'Lynton Cottage' ('Needlemakers'), 'Farthing Cottage', 'Regency Cottage' – 'The Boot', 'Michaelmas Cottage', 'Walnut Orchard'.

Walk No. 3

The Bell – along The Green, down School Lane and Lower Green Lane, back up Dark Lane, passing....

'The Old Farmhouse', 'Village Pond', 3 barns – 'Great Barn', 'The Caveings', 'Hideaway' – 'The Old Plough' 'The Forge', 'Furze Farmhouse', 'The Old House', 5 cottages – 'The Thatches', 'Knoll Cottage', 'No. 7', 'No. 9', 'Arden Cottage' – 'Lammas Cottage', 1 cottage - 'Old Sawpit Cottage', 'Rose Cottage' ('Mead House'), 'Elder Tree Cottage' ('Lacemakers'), 'Lower Green Farm', 'The Close', 'Vine Cottage', 'Hicks Cottage', 'Merrifield', 'The Rosaries'.



Chearsley Village Historical Society – key areas?

- Agree role of new CVHS organisation
- Set up 'project groups' to manage village 'events' and 'initiatives'
- Organise meetings with invited speakers
- Liaise with Bucks 'heritage' organisations
- Carry out research, including contact with local history 'experts'
- Recorded interviews with 'longstanding' Chearsley residents
- Create and maintain 'archive' of historical records, including digital library
- Seek external funding from relevant organisations e.g. National Lottery Heritage Fund
- Other areas....?



Bucks 'Heritage' Resources



Buckinghamshire's Heritage Portal

https://heritageportal.buckinghamshire.gov.uk/globalsearch/index?q=chearsley&em=true

https://heritageportal.buckinghamshire.gov.uk/theme/tbc744



https://archives.buckinghamshire.gov.uk/search/all:records/0_50/all/score_desc/Chearsley

Bucks Archaeological Society A key source for architecture, history and heritage across the historic county of Buckinghamshire.



Chearsley Pubs





The Plough (The Old Plough)




The White Horse (The Old Bakery)



The Boot



The Red Lion (Cloverdale)



The Pig & Whistle (Merrifield – The Mansion)

School Reunion








1900









Centenary Pageant 1980

1988

Bird's-eye view.....





Junction of Aylesbury Road/Canon Hill



Field below St Nicholas Church


The CVHS needs you....!!!



"So we come to the end of more than a thousand years of village history which, except for the last three decades, have revolved around the parish as a farming community. As we have seen, the decade of the 1960s really was a watershed, a time in which the village changed forever.

By 1993 the population had grown to over 500, and the 'long-term' residents (living here for 25 years or more) only constituted a sixth of the electorate, compared with a third only thirty years earlier. Most of the modern population is more mobile and transitory than it ever was before...."

Ted Hooton 'Chearsley – living through history" 1993



"What is the future of Chearsley?

We have in this year of 1977 celebrated the Queen's Silver Jubilee and all the many exciting events leading up to and during Jubilee week itself seem to have drawn all sections of the village together in a wonderful way.

Let us hope that the communal functions and the ensuing spirit of goodwill will continue and that the present and future generations of Chearsley inhabitants will remember with pride their past heritage."

Dennis Lane 'A short history of our village – Chearsley' 1977

